





ERODITE Training and Transnational Event

Thessaloniki, Greece May 31 – June 3, 2023

Dear Colleagues,

We cordially invite you to the ERODITE Training and Transnational Event that will take place in Thessaloniki, Greece between May 31st, 2023 and June 3rd, 2023. Every day the program foresees a total of eight hours of involvement with the necessary coffee and lunch breaks. The daily schedule will be split in three 1.5-hour sessions, 9:00-10:30 a.m., 11:00-12:30 a.m. and 14:00-16:00 p.m., with a 30-minute coffee break and a two-hour lunch break. All lectures will take place at the Aristotle University of Thessaloniki Research Dissemination Center.

Tuesday May 30, 2023

Arrival of participants and settling at hotels.

Day 1 – Wednesday	May 31, 2023 Good practices in	Good practices in Lecturing and ERODITE Platform	
09:00 – 10:30	Lecturing 101 on satellite geodesy	Assist. Prof. Dimitrios Anastasiou (NTUA)	
10:30 - 11:00	Coffee break		
11:00 – 12:30	The use of 3D laser scanners in geomatic applications	Prof. Vassilios Pagounis (UNIWA)	
12:30 - 14:00 14:00 - 16:00	Lunch break The ERODITE platform	Dr Belal Zaqaibeh (JADARA)	

Day 2 – Thursday June 1, 2023		Climate change, GNSS, UAVs and Laser Scanners
10:00	Pick-up from hotels	
10:30 - 11:30	Trip to the Vergina archeo	logical site
11:30 - 14:30	The contribution of geoma	atics to documenting cultural heritage sites
14:30 - 17:00	Lunch break	
17:00 - 18:00	Trip to Thessaloniki	

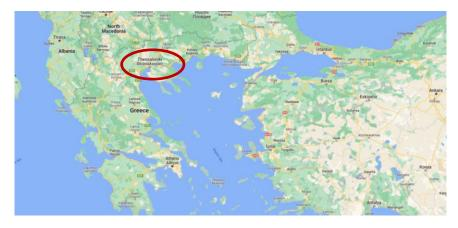
Day 3 – Friday June 2,	2023 Practical example	Practical examples on surveying cultural heritage sites	
09:00 – 10:30	EO data for monitoring climate change	Prof. George Vergos (AUTH)	
10:30 - 11:00	Coffee break		
11:00 - 12:30	GNSS networks, receivers and processing	Prof. Christos Pikridas (AUTH)	
12:30 - 14:00	Lunch break		
14:00 - 16:00	Modern surveying with UAVs, slams, laser	Prof. Vassilios Tsioukas (AUTH)	
	Scanners and practical examples		
20:00 –	Official dinner (TBD)		

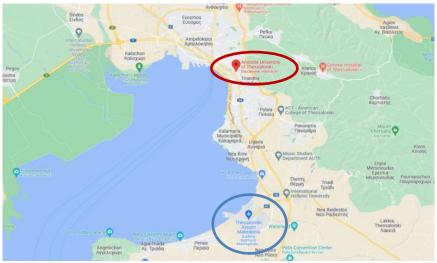
Day 4 – Saturday June	3, 2023 <i>ERODI</i>	ITE Management Board and Quality Control meeting
09:00 - 10:30	ERODITE Management Board Med	eting All participants
10:30 - 11:00	Coffee break	
11:00 – 12:30	ERODITE Quality Control Meeting	g All Participants
12:30 - 14:00	Lunch break	
14:00 – 16:00	Conclusions and adjourn	All participants

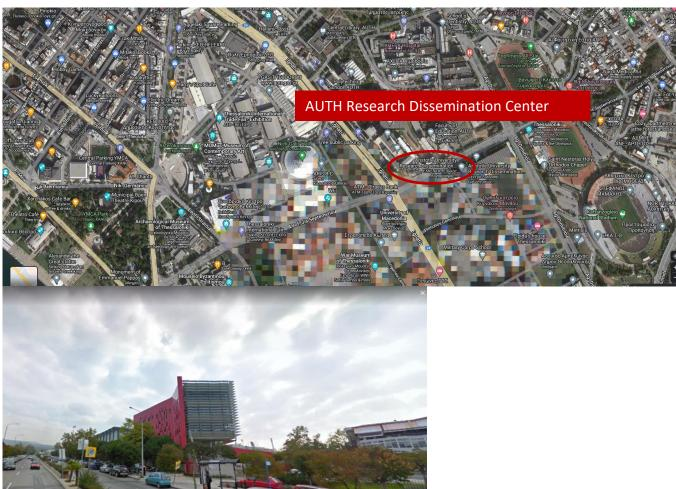
Organizers

Prof. Vassilios N. Grigoriadis	Department of Geodesy and Surveying, School of Rural and Surveying Engineering, Aristotle University of Thessaloniki
Prof. Christos Pikridas	Department of Geodesy and Surveying, School of Rural and Surveying
Prof. Konstantinos Tokmakidis	Engineering, Aristotle University of Thessaloniki Department of Geodesy and Surveying, School of Rural and Surveying
	Engineering, Aristotle University of Thessaloniki
Prof. Vassilios Tsioukas	Department of Geodesy and Surveying, School of Rural and Surveying
	Engineering, Aristotle University of Thessaloniki
Prof. Georgios S. Vergos	Department of Geodesy and Surveying, School of Rural and Surveying Engineering, Aristotle University of Thessaloniki

Where is what – Locations and whereabouts







All days the event will be organized in the AUTH Research Dissemination Center (Amphitheatre II). For directions please use the following link via google maps (Leof. 3is

Septemvriou, Thessaloniki 546 36 - https://goo.gl/maps/zbbigCZMiNctEww97). During the event, direction signs will be available.

Local public transport in Thessaloniki

Details on the available public transport in Thessaloniki can be found at the OASTH webpage (https://oasth.gr/).